Public Document Pack Winchester City Council

Meeting The Overview and Scrutiny Committee

Date and Time Wednesday, 20th March, 2019 at 6.30 pm.

Venue Walton Suite, Guildhall, Winchester

Agenda Item.

9. City of Winchester Movement Strategy (CAB3140) – Presentation (Pages 3 - 22)

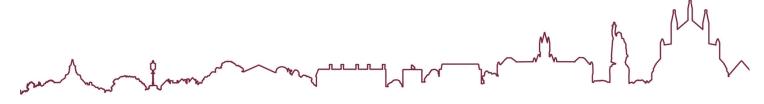
Presentation

City Offices Colebrook Street Winchester SO23 9LJ 25 March 2019

L Hall Head of Legal Services (Interim)


Agenda Contact: Claire Buchanan, Senior Democratic Services Officer

Tel: 01962 848 438 Email: cbuchanan@winchester.gov.uk





CITY OF WINCHESTER MOVEMENT STRATEGY



Page 3

ISSUES FACING THE CITY

Air quality, health and environment: Has improved but more action needed.	Traffic levels: Dominates city centre, key corridors and unsuitable routes.		
Congestion: Traditional improvements no longer an option.	Walking: High levels already but disjointed routes varying in quality with busy roads creating barriers.		
In-commuting: High volumes during the week mainly by car with majority using private parking. 20,000 commuters per day & 7000 commute out. 16,000 daily car trips.	Buses: Unreliable journey times with no competitive advantage over other traffic.		
One-way system: Barrier for all movements and draws traffic in unnecessarily.	Park and ride: Buses often full at peak times and can be delayed by congestion. Car parks nearing operational capacity.		
Cycling: Lack of space and priority deters all but confident cyclists. Low levels of cycling to school.	Growth: Need well planned change over time for city to continue thriving as popular and important district centre.		




WHY WINCHESTER NEEDS A STRATEGY

- Previous transport strategies for Winchester have focussed on managing vehicle numbers entering the city centre, whilst ensuring Winchester remains a thriving and pleasant place to live, work and visit.
- The park and rides are now busy, as are the city centre car parks.
 Traffic demand is set to grow and, over time, more development is planned.
- The city centre is dominated by traffic, with peak time congestion on main roads and little room to accommodate additional vehicle traffic.
- A new strategy is required which reflects and addresses both current and future needs. This is vital to securing Winchester's future economic growth and prosperity - and making the city a healthier place to live, work and visit.

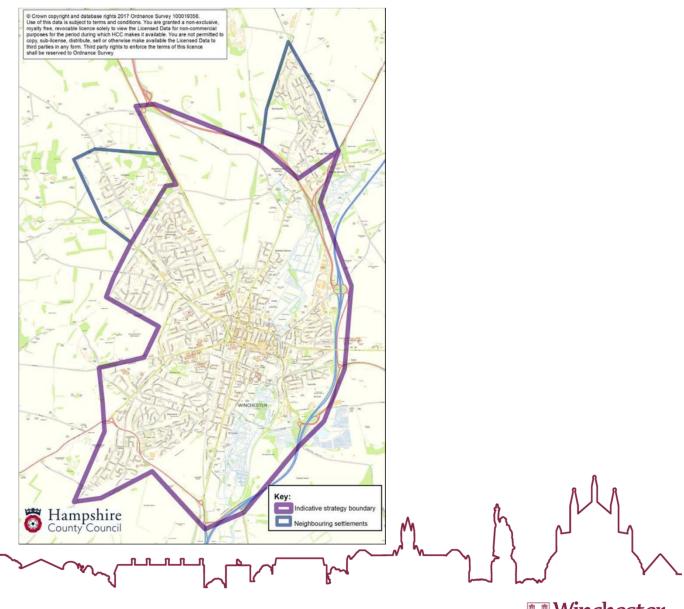


WORKING TOGETHER TO FIND SOLUTIONS

- In 2017 Hampshire County Council and Winchester City Council decided to work on developing a strategy to tackle the transport issues facing the city.
- Culmination of 18 months work.
- It is a joint high level policy document that sets out an agreed vision and long-term priorities for travel and transport improvements in Winchester over the next 20-30 years.
- Includes an action plan what where when



THE STRATEGY AREA



 Evidence base including census data, traffic counts, traffic master (DfT – average link journey times and speeds), parking data, real time passenger information.

 Computer (micro simulation and strategic transport) modelling.

 Extensive public consultation and engagement.

²age 8



CONSULTATION

- October and December 2017 an open consultation took place on travel and transport constraints within Winchester
- Suggested how these might be addressed to improve movement throughout the city
- This included three suggested priorities for a Movement Strategy:
 - achieving the right balance between different types of traffic (including pedestrians and cyclists)
 - supporting growth and economic vibrancy
 - improving air quality
- Workshops with interest groups and stakeholders



RESPONSES

- Over 1300 representations made and following a phone survey of Winchester residents, more than 2000 responses were received from people who live, work or visit the city.
- In light of comments and feedback received on the first round of engagement the three priorities were refined to:
 - reduce city centre traffic
 - support healthier lifestyle choices and
 - o invest in infrastructure to support sustainable growth



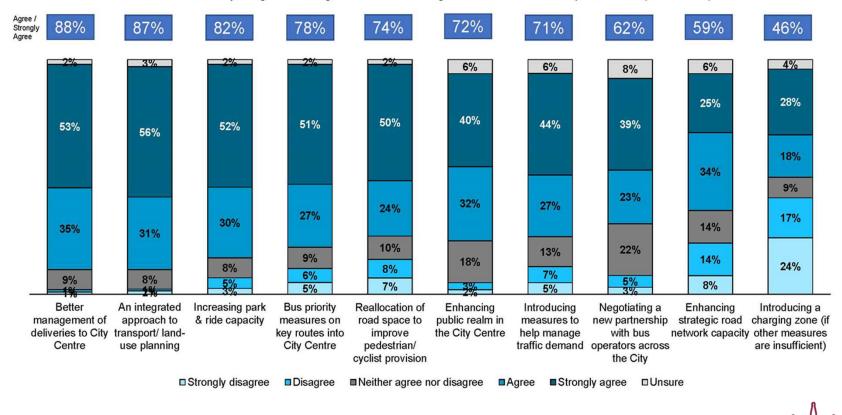
EMERGING STRATEGY

- Emerging strategy informed by the consultation responses and evidence base/modelling
- Consultation on the emerging strategy between November 2019 and January 2019
- Attracted over 900 responses
- Drop-in sessions held for parish councils, interest groups and other stakeholders
- Responses help shape the final strategy



FEEDBACK

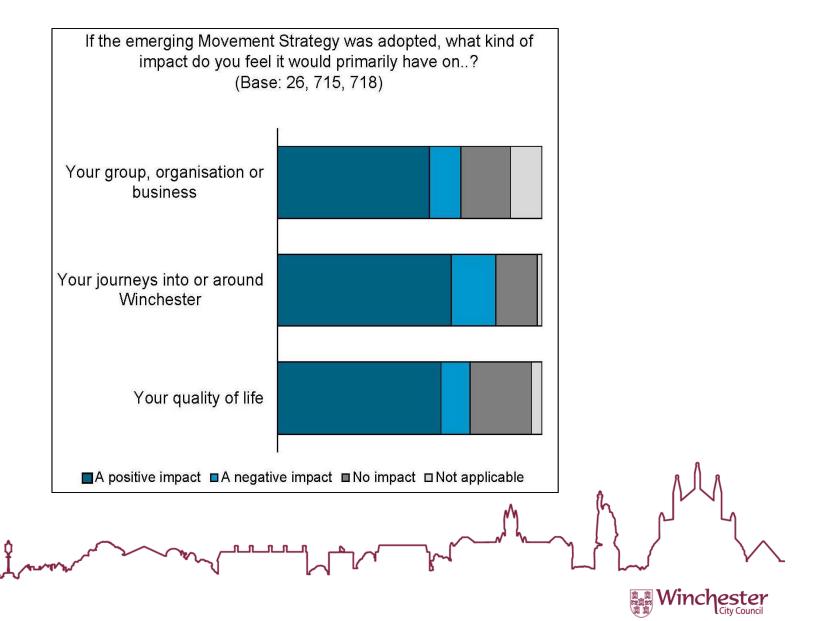
To what extent do you agree or disagree that the following measures should be implemented? (Base: c764)



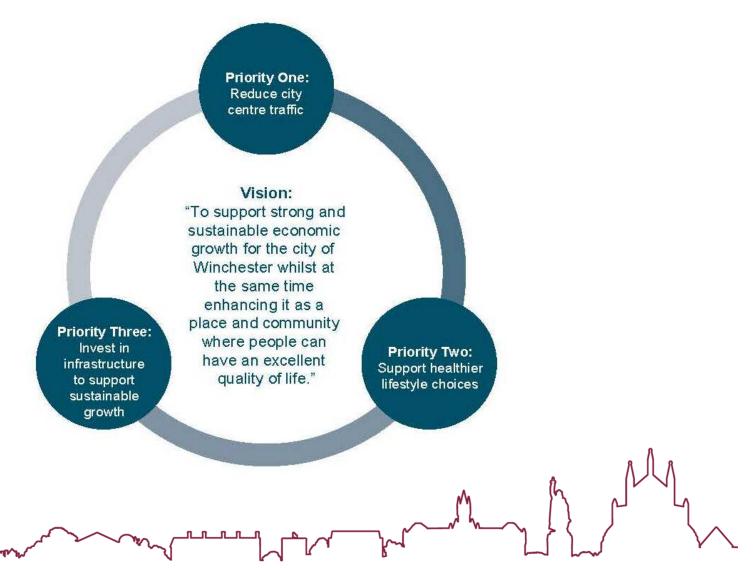




FEEDBACK



VISION AND THEMES





PRIORITY 1: REDUCING CITY CENTRE TRAFFIC

The key measures:

- Park and Ride expansion (up to 3000 new spaces)
- Bus Priority measures like bus gates in Southgate Street
- An enhanced "Bus Partnership"
- Demand management including travel planning and a new parking strategy

Why:

- Park and ride approaching capacity
- Park and ride bus services are delayed in traffic

What is the impact?

- Early modelling shows a significant reduction in traffic in the town centre
- Air quality is enhanced



PRIORITY 2: SUPPORTING HEALTHIER LIFESTYLES

The key measures:

- Redistribution of road space to walking and cycling
- We considered charging schemes

Why:

- Poor air quality
- Barriers to movement by sustainable modes
- Perceptions of and actual road safety issues

What is the impact?

- More space for people
- More active lifestyles are encouraged
- Less exposure to emissions



PRIORITY 3: INVESTING IN INFRASTRUCTURE TO SUPPORT SUSTAINABLE GROWTH

The key measures:

- Enhance City Centre Public Realm
- Junction 9 and other strategic road enhancements
- Better management of deliveries

Why:

- To attract more people to Winchester and give them a world class experience
- To keep strategic traffic out of Winchester and on the motorway
- To reduce the negative impacts of deliveries

What is the impact?

- More commercial activity
- A reduction in traffic levels
- Improved air quality
- More active lifestyles




THE STRATEGY IN SHORT

- 3-5 year Action Plan
- Provide a high quality alternative to driving into town by increasing park and ride capacity
- Make park and ride and bus service reliable and fast by implementing bus priority
- Take advantage of lower traffic levels to improve the public realm and redistribute road space to walking and cycling
- Reinforce the measures with demand management and integrated land use and transport planning policies



NEXT STEPS

- Scope out and commission a park and ride and bus priority study
- Develop a Local Cycling and Walking Implementation plan
- Develop a public realm plan for the city centre
- Start work on travel plan forums and better delivery planning



FUNDING TO TAKE FORWARD

Component	Development	Implementation
Park and Ride - increasing the capacity of Park and Ride	£200k	
Bus priority - introducing bus priority measures on key radial routes into the city centre	£80k	
Bus operator partnership - New bus partnership with bus operators across the city	£20k	
Traffic Demand Management (TDM)	£50k	
Walking and Cycling: City centre walking/ cycling facilities, including access to key destinations (rail station, leisure centre) Worthy Lane pedestrian access	£50k	>£500k
Enhancing public realm in the city centre: Public Realm plan	£100k	
Deliveries - better management of deliveries of goods to the city centre	See TDM	
Integrated planning - an integrated approach to transport planning and land-use planning	nil	nil
Enhancing strategic road network capacity – M3	Funded through Highways England	
Total Revenue Funding	£500k	2
Total Capital Funding		>£500k



COMMITMENT TO IMPLEMENT THE STRATEGY

- City Council to invest £500k to develop the schemes in the Action Plan including £250k of CIL
- Continue to work with Hampshire County Council to deliver
- Delivery will require substantial investment
- Explore additional funding opportunities regional and national.
 Winchester EM3 LEP local growth fund application
- Actions the City Council can take forward now Vaultex for additional P&R provision
- Car Parking Strategy





Any questions?

